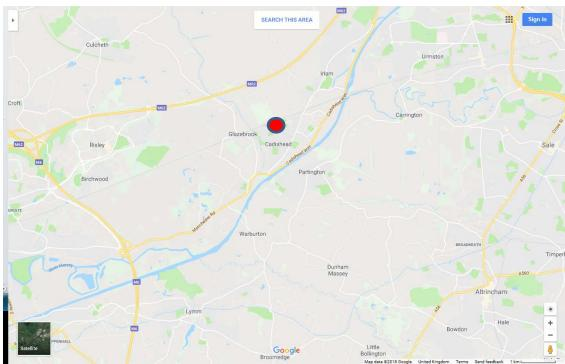
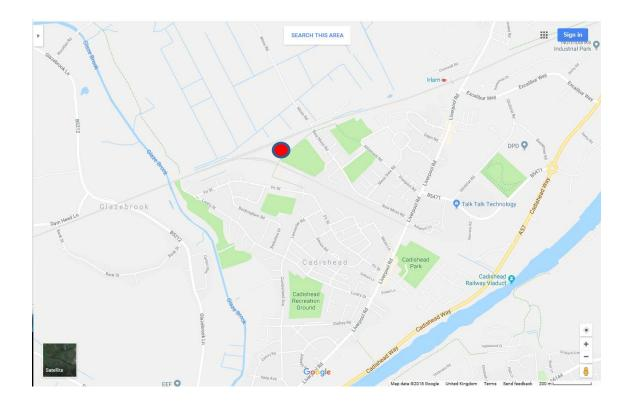
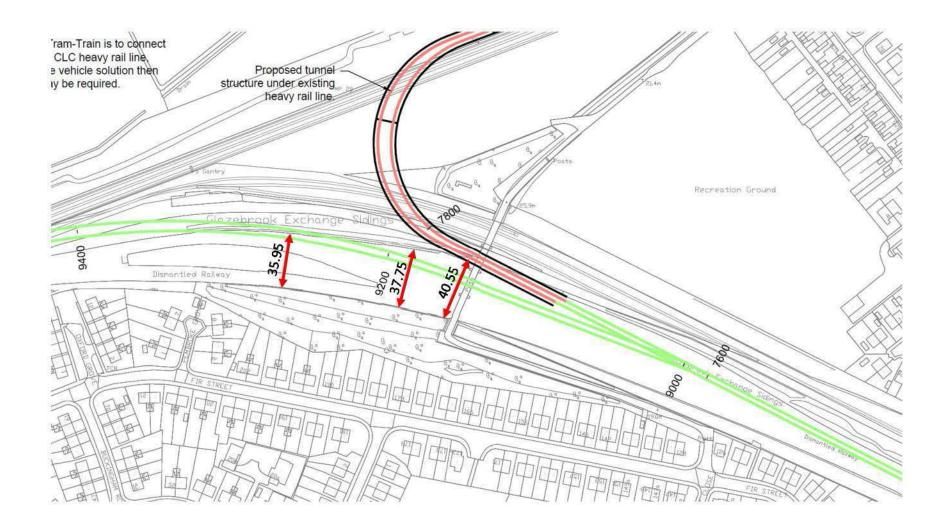


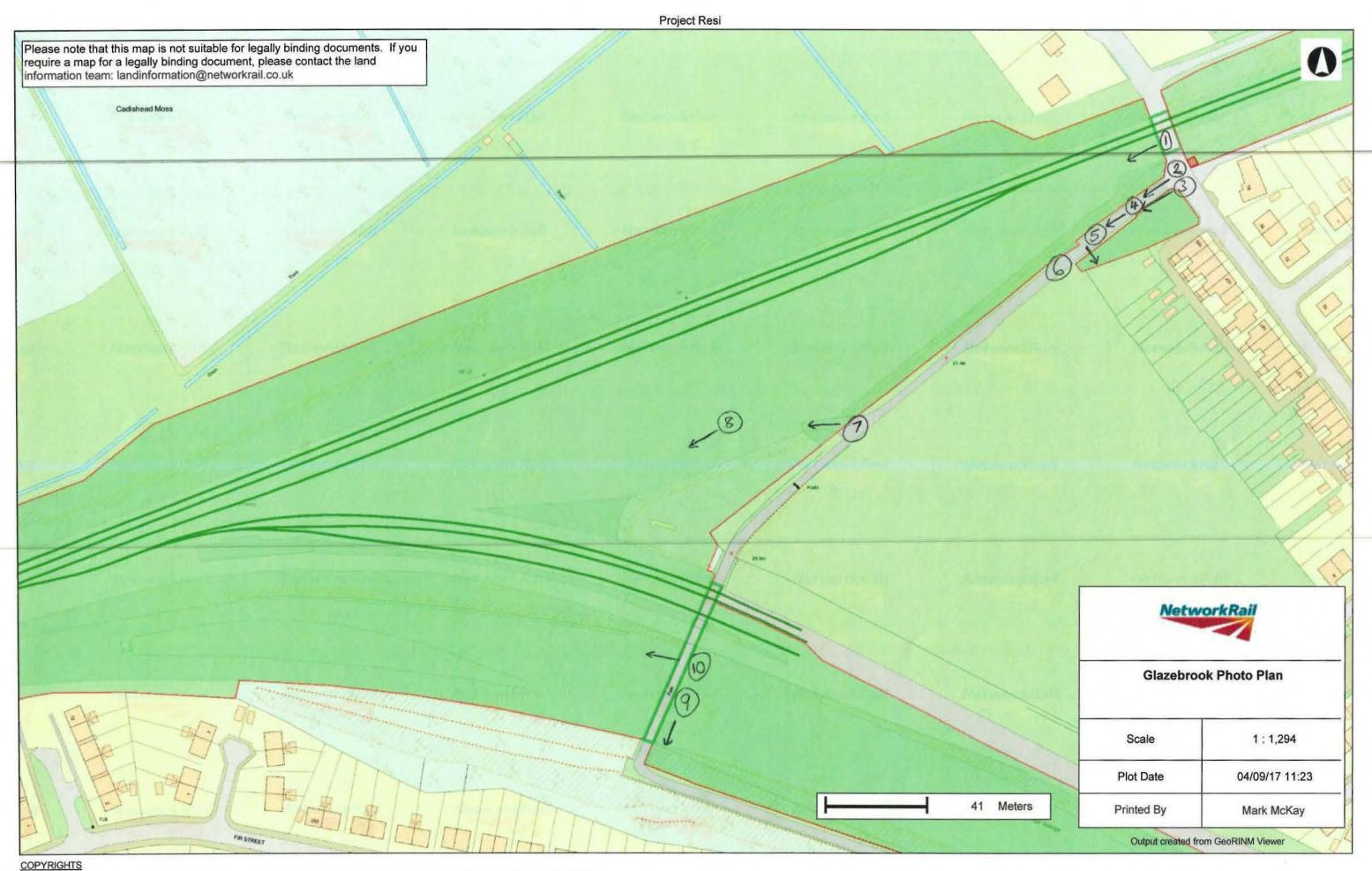
<u>Glazebrook Location Plans –</u> As indicated by red circle











This product includes map data licensed from Ordnance Survey. © Crown copyright and database rights 2017 Ordnance Survey 0100040692.

© Local Government Information House Limited copyright and database rights 2017 Ordnance Survey 0100040692.

Contains British Geological Survey materials © NERC 2015

The Five Mile Line diagrams are copyright of Waterman Civils and must not be passed to any third party.



Figure 1 - 28 April 2017 11:27am



Figure 2 - 28 April 2017 11:28am



Figure 3 - 28 April 2017 11:28am



Figure 4 - 28 April 2017 11:30am



Figure 5 - 28 April 2017 11:30am



Figure 6 - 28 April 2017 11:33am



Figure 7 - 28 April 2017 11:33am



Figure 9 - 28 April 2017 11:41am



Figure 8 - 28 April 2017 11:41am



Figure 10 - 28 April 2017 11:41am